

International Journal of Advanced Research in Computer and Communication Engineering Vol. 4, Issue 12, December 2015

Implementation of Affordable Éclat Public **Transportation Systems**

S. Seshagiri Rao¹, B. Nancharaiah²

Dept of ECE, NRI Institute of Technology, Guntur ^{1, 2}

Abstract: This paper proposes and provides a solution for upgrading Éclat (advanced) public transportation System (EPTS) administrations establishment on GPS and GSM in Vijayawada city a bit of a condition of Andhra Pradesh. The framework stands of three modules: In-BUS Module, BASE Station Module and BUS Stop Module. Outfit with ARM and GSM&GPS modem, BUS Station Module sends the instatement data containing the transport number and tag number to In-BUS Module and BASE Station Module utilizing SMS. The ARM establishment In-BUS Module comprising chiefly of a GPS beneficiary and GSM modem then begins transmitting its area and number of travelers to BASE Station Module. BASE Station Module outfit with an ARM unit and GSM modems interfaced to PCs is intended to follow along record of each transport, forms client Solicitation around a careful transport area out of BUS Station and overhauls transports area on transport stops. Transport Stop Module is introduced at each transport stop and withstands of a GSM modem, memory unit and speck grid show all interfaced to a microcontroller. This module gets transports area data coming towards that prevent from BASE Station module and showcases the data on a dab (digital audio broadcasting) network show. A for every stop factual examination is completed taking into account the quantity of travelers and a good specify report forward with this test is sent to Andhra Pradesh Government Transportation Department to have a keep an eye on the fulfillment and administrations oblation by transporters to mundane individuals. The outcomes have demonstrated that the created framework is valuable for encouraging individuals utilizing open transportation administrations.

Keywords: Embedded ARM, GPS, GSM, RF-ID Module, Transportation System.

I. INTRODUCTION

transportation frameworks (ITS) applications. As of late, System mainly depends on GPS only [15]. Some of the the quantity of vehicles in India has expanded immensely, prompting serious movement clog and contamination in urban territories, especially amid top periods. An attractive methodology to manage such issues is to move more individuals from individual vehicles to open transport by giving better administration (accommodation, solace etc)[1].In this proposed framework we presented propelled open transportation frameworks (APTS) for open administration. Propelled open transportation frameworks (APTS) are a standout amongst the most critical ITS applications, which can essentially enhance the movement circumstance in India. One such application will be to give exact data about transport entries to travelers, prompting diminished holding up times at transport stops.

This needs a continuous information gathering method, a brisk and solid expectation system to ascertain the normal travel time taking into account constant information and educating the travelers with respect to the same [2]. The extent of this proposed framework is to utilize worldwide situating framework information gathered from open transportation transports handling on urban roadways in the city of Vijayawada, India, to foresee go times.

The execution of the proposed framework is observed to be promising and anticipated that would be profitable in the improvement of Éclat open transportation frameworks (EPTS) in India [16]. The work exhibited here is one of the first endeavors at continuous fleeting forecast of travel time for ITS applications in Indian movement conditions.

II. LITERATURE SURVEY

Travel time data is a basic segment of numerous clever In present days we are using the public transportation advanced transportations system using the combination of both GSM and GPS technologies but they are not up to the mark for giving cent percent results [14]. According to the latest survey the Transportation Corporations are groaning in long standing Losses. So they are looking for alternative means to raise the revenue but they are not so productive.

> Here in this paper shows a way to increase the revenues as well as hearts and mind of the general public by providing good services.

III. EPTS SYSTEM ARCHITECTURE

The proposed system hardware components are shown in Fig.1.

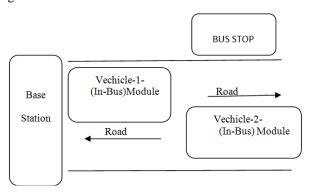


Fig.1. EPTS System Architecture


IJARCCE



International Journal of Advanced Research in Computer and Communication Engineering Vol. 4, Issue 12, December 2015

Prototype model of EPTS Architecture

With the required hardware components is shown in the given Fig.2.






Fig.2.Prototype model of EPTS Architecture

Global Position System (GPS)

Was used in three modules In-Bus module, bus stop module and Base station Module. GPS used in this paper for tracking the vehicle current position. This gives exceedingly precise position data and can be utilized for an assortment of area, ocean, and air applications. GPS was created by the U.S. Division of Defense (DOD) [6]. The framework comprises of a group of stars of 24 geostationary satellites, circling around 11,000 miles over the Earth's surface[9]. GPS was committed singularly for military utilize and has as of late been declassified for regular citizen utilization. To get GPS data, a remote collector equipped for the non military personnel L1 recurrence (1575.42 MHz) is needed. The GPS collector measures separations to four or more satellites at the same time. Utilizing triangulation [9]. The collector can focus its scope, longitude, and elevation.

Global System for Mobile Communication (GSM)

Was used in three modules as shown in Fig.1. GSM used in this paper for the purpose of transmitting the vehicle position and number of passengers information to both base station module and bus stop module. It has turned into the world's quickest developing correspondence standard. It considers consistent and secure availability between systems on a worldwide scale. Computerized encoding is utilized for correspondence, and time division various access (TDMA) transmission systems give an extremely effective information rate/data content proportion [10]. While GSM is turning into the standard for individual to person correspondence, the circuit-exchanged system limits information transmission. General Packet Radio Service (GPRS) was produced to diminish this impediment.

Advance RISC Machine (ARM) LPC 2148

Was used In-Bus module for the purpose of executing the incoming information and sending the outgoing information at fast rate. The LPC2148 microcontrollers are taking into account a 32/16 bit ARM7TDMI-S CPU consolidates the microcontroller with installed fast blaze memory running from 32 Kbytes to 512 Kbytes.

A 128-bit wide memory interface and exceptional the RFID per user and labels happens remotely and for the quickening agent structural planning empower 32-bit code most part does not oblige an observable pathway between execution at the greatest clock rate.

For discriminating code size applications, the option 16-bit Thumb mode decreases code by more than 30 % with negligible execution penalty. Due to their modest size and low power utilization, LPC2141/2/4/6/8 are perfect for applications where scaling down is a key prerequisite, for example, access control and purpose of-offer.

A mix of serial interchanges interfaces going from a USB 2.0 Full Speed gadget, various UARTS, SPI, SSP to I2Cs and on-chip SRAM of 8 Kbytes up to 40 Kbytes, make gadgets exceptionally appropriate correspondence portals and convention converters, delicate modems, voice acknowledgment and low end imaging, giving both vast cradle size and high preparing force[5].Different 32-bit clocks, single or double 10-bit ADC(s), 10-bit DAC, PWM channels and 45 quick GPIO lines with up to nine edge or level delicate outer intrude on pins make these microcontrollers especially suitable for modern control and restorative frameworks

Microcontroller (8051)

Was used in both Bus stop and Base station module. For the purpose of interfacing LCD system for displaying the station of Bus running time and number of passengers present. A Micro controller comprises of an intense CPU firmly combined with memory, different I/O interfaces, for example, serial port, parallel port clock or counter, interfere with controller, information securing interfaces-Analog to Digital converter, Digital to Analog converter, incorporated on to a solitary silicon chip. On the off chance that a framework is created with a microchip, the planner needs to go for outer memory, for example, RAM, ROM, EPROM and peripherals. In any case, controller is given every one of these offices on a solitary chip[4].Improvement of a Microcontroller lessens PCB size and expense of configuration.

Radio Frequency identifier (RFID)

Is a programmed distinguishing proof strategy, depending on putting away and remotely recovering information utilizing gadgets called RFID labels or transponders A RFID tag is an article that can be connected to or consolidated into an item, creature, or individual with the end goal of ID utilizing radio waves. A few labels can be perused from a few meters away and past the viewable pathway of the per user. Most RFID labels contain less than two sections. One is a coordinated circuit for putting away handling data, adjusting, demodulating a Radio Frequency Signal and other particular capacities. The second section is a reception apparatus for accepting and transmitting the signal [7]. Chip less RFID takes into account discrete distinguishing proof of labels without a coordinated circuit, in this way permitting labels to be printed specifically onto resources at a lower expense than customary labels. The RFID process system is shown in Fig.3. Basically, the two fundamental segments included with constant copying and inserted follow bolster, that in a Radio Frequency Identification framework are the Transponder (labels that are connected to the article) and the Interrogator (RFID per user). Correspondence between the gadgets.

IJARCCE



International Journal of Advanced Research in Computer and Communication Engineering Vol. 4, Issue 12, December 2015

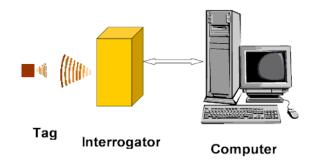


Fig.3. RFID process system

A. Radio Frequency identifier (Transponder/tag):

A RFID transponder, considered as a cutting edge scanner tag, is a miniscule microchip that is joined to a reception apparatus. They arrive in a wide mixed bag of sizes, shapes, and frames and can be perused through most materials except for conductive materials like water and metal, yet with alterations and situating even these can be succeed. The RFID tag is shown in Fig.4.

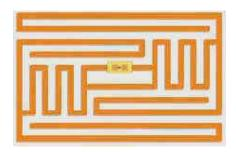


Fig.4.RFID tag

Passive tags & active tags

Passive RFID requires stronger signals from the reader, and the signal strength returned from the tag is constrained to very low levels[8]. Active RFID allows very low-level signals to be received by the tag (because the reader does not need to power the tag), and the tag can generate high-level signals back to the reader. Additionally, the Active RFID tag is continuously powered, whether in the reader field or not. Active tags can also 'beacon,' or initiate communication with a reader (or other tags) when certain conditions are present. Active tags can contain external sensors to monitor temperature, humidity, motion, and other conditions. The passive &active tag working shown in Fig. 5.

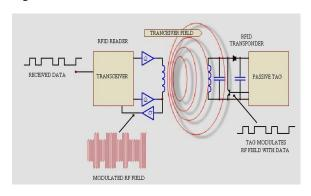


Fig.5.Passive&activetagworking

Semi-passive tags

Semi-uninvolved labels are like dynamic labels in that they have their own energy source, yet the battery just powers the microchip and does not control the television of a sign. The reaction is typically fueled by method for backscattering the RF vitality from the per user, where vitality is reflected back to the per user as with aloof labels. An extra application for the battery is to power information stockpiling. Semi-inactive labels prompt more noteworthy affectability than latent labels, commonly 100 times additional[14]. The upgraded affectability can be utilized as Semi-inactive labels have three fundamental preferences: more noteworthy affectability uninvolved labels; longer battery fueled life cycle than dynamic labels; they can perform dynamic capacities, (for example, temperature logging) under their own energy, notwithstanding when no per user is available for controlling the hardware. But in the given paper we used either active or passive tags because they did not require any additional Supply.

B. RFID reader/ Interrogator:

A RFID per user commonly contains a module (transmitter and collector), a control unit and a coupling component (receiving wire). The per user has three fundamental capacities: stimulating, demodulating and disentangling[11]. What's more, peruses can be fitted with an extra interface that changes over the radio waves came back from the RFID tag into a frame that can then be gone on to another framework, like a PC or any programmable rationale controller. Hostile to Collision calculations allow the synchronous perusing of extensive quantities of labeled articles, while guaranteeing that every tag is perused just once RFID operates in several frequency bands. The RFID interrogator working is showing in Fig.6.

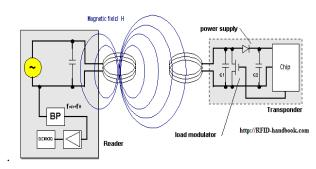


Fig.6. RFID interrogator

IV. SYSTEM MODULES

The entire framework comprise of three modules: Base Station Module, In-BUS Module and Bus Stop Module.

A. Base station module

Base Station Module is introduced at transport terminals from where the transport will leave. It comprises of a LASER and a GSM modem associated with a PC. At the season of passage of a transport into the terminal a LASER sensor recognizes it. The administrator sitting at the terminal enters the permit plate number in database. A check number is then creates likewise and allocated to the

IJARCCE



International Journal of Advanced Research in Computer and Communication Engineering Vol. 4, Issue 12, December 2015

transport e.g., transport leaving the terminal first will be relegated a number 1. The course number of transport alongside the bearing data, relegated check number and tag number is sent to the BASE Station by means of GSM. An illustration of the transmitted header is of the structure "99U01LZR7240" where "99" is the transport course number issued by Transportation Department; "U" is upward bearing of transport ('D' will be descending bearing), "01" is the check number allotted to the transport and "LZR7240" is tag number of transport. An "ON" sign is likewise transmitted to the In-BUS Module introduced in the transport for instatement.

B .In-BUS Module

In-BUS Module is introduced inside each transport and consists of a GPS recipient, a GSM modem, a NVRAM, infrared item tallying sensors, door opening/shutting sensors and a crisis catch; all interfaced to ARM microcontroller. This module begins transmitting transport area to the BASE Station After accepting the instatement sign structure BUS Station Module,. At every stop, when the driver opens the entryway, a hinder is created and microcontroller begins tallying the quantities of travelers entering and leaving the transport with the assistance of infrared sensors[12]. This check esteem on per stop premise is transmitted to the BASE Station. If there should be an occurrence of a crisis circumstance (e.g., when shortcoming happens in transport), driver can press the crisis catch to advise BUS what's more, BASE Station units about the area of transport. The BUS station administrator can then alter the calendar in like manner and send an extra transport for encouraging the travelers.

C. BUS Stop Module

This module is introduced at each transport stop to tell the traveler about the area of transports coming towards that stop. It contains a GSM modem, a NV-RAM and dab framework show; all interfaced to 89C52 microcontroller [13]. Subsequent to accepting the transport area information as prevent names from BASE station, microcontroller stores it in nonvolatile RAM.

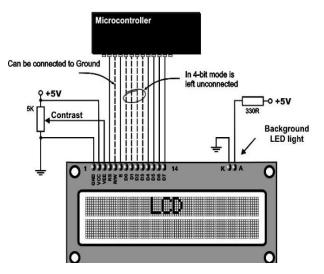


Fig.7. Bus stop module

transport e.g., transport leaving the terminal first will be Microcontroller in the wake of recovering the put away relegated a number 1. The course number of transport data shows it on a 3x15 dab network show. The alongside the bearing data, relegated check number and microcontroller revives the data with am rate of 10 tag number is sent to the BASE Station by means of GSM. seconds.

If there should be an occurrence of a crisis circumstance, the area of next approaching transport is shown demonstrated in fig, clarifies the LCD showing at the bus station. The bus stop module structure is shown in Fig.7.

V. CONCLUSION

This paper is implemented with the aid of GPS and GSM. Cost will be minimized by using EPTS Compare to Present Architecture [14].EPTS also encourage the general public who use open transport with more secure. in this manner the EPTS decreases the waiting time at the Bus stops and the citizen can rearrange his calendar in like manner. The EPTS also suggest the Transport Corporation whether to increase or decreases the services according to the occupancy rate in the particular Route.

ACKNOWLEDGEMENT

I am using this opportunity to express my gratitude to everyone who supported me throughout the course of this M. Tech paper. I am thankful for their aspiring guidance, invaluably constructive criticism and friendly advice during the paper work. I am sincerely grateful to them for sharing their truthful and illuminating views on a number of issues related to the paper.

I express my warm thanks to **Mr. K. Srihari Rao** Head of ECE department for his support and guidance at NRI Institute of Technology, Guntur.

REFERENCES

- [1] M. A. Al-Taee, O. B. Khader, and N. A. Al-Saber," Remote monitoring of Automobile diagnostics and location using a smart box with Global Positioning System and General Packet Radio Service," in Proc. IEEE/ACS AICCSA, May 13–16, 2007, pp. 385– 388.
- [2] J. E.Marca, C. R. Rindt, M.Mcnally, and S. T. Doherty, "A GPS enhanced in-Automobile extensible data collection unit," Inst. Transp. Studies, Univ.California, Irvine, CA, Uci-Its-As2010,pp.00-9.
- [3] C. E. Lin, C.-W. Hsu, Y.-S. Lee, and C.C.Li, "Verification of unmanned air Automobile flight Control and surveillance using mobile communication," J. Aerosp. Comput. Inf. Commun., vol. 1, no. 4, Apr. 2004, pp. 189–197.
- [4] Hapsari, A.T., E.Y. Syamsudin, and I. Pramana, "Design of Automobile Position Tracking System Using Short Message Services And Its Implementation on FPGA", Proceedings of the Conference on Asia South Pacific Design Automation, Shanghai, China, May 2005.
- [5] Fan, X., W. Xu, H. Chen, and L. Liu, "CCSMOMS:A Composite Communication Scheme for Mobile Object Management System", 20th International Conference on Advanced Information Networking and Applications, Volume 2, Issue 18-20, April 2006, pp. 235–239.
- [6] Hsiao, W.C.M., and S.K.J. Chang, "The Optimal Location Update Strategy of Cellular Network Based Traffic Information System", Intelligent Transportation Systems Conference, 2012,pp.5-10
- [7] Tamil, E.M., D.B. Saleh, and M.Y.I. Idris, "A Mobile Automobile Tracking System with GPS/GSM Technology", Proceedings of the 5th Student Conference on Research and Development (SCORED), Permala Bangi, Malaysia, May 2007.

ISSN (Online) 2278-1021 ISSN (Print) 2319 5940

IJARCCE



International Journal of Advanced Research in Computer and Communication Engineering Vol. 4, Issue 12, December 2015

- [8] Ioan Lita, Ion Bogdan Cioc and Daniel Alexandru Visan, "A New Approach of Automobile Localization System Using GPS and GSM/GPRS Transmission," Proc. ISSE '06, 2006, pp. 115-119.
- [9] T. Krishna Kishore, T.Sasi Vardhan, N.Lakshmi Narayana, 'Automobile Tracking Using a Reliable Embedded Data Acquisition Sysytem With GPS and GSM', International Journal of ComputerScience and Network Security, VOL.10 No.2,2010.pp.286-291.
- [10] Wen Leng and Chuntao Shi, "The GPRS-based location system for the long-distance freight", ChinaCom '06, Oct.2006,pp.1-5.
- [11] C. E. Lin, C. C. Li, S. H. Yang, S. H. Lin; C. Y. Lin, "Development of On-Line Diagnostics and Real Time Early Warning System for Automobiles," in Proc. IEEE Sensors for Industry Conference, Houston, 2005, pp. 45-51.
- [12] C. E. Lin and C. C. Li, "A Real Time GPRS Surveillance System using the Embedded System," J. Aerosp. Comput., Inf. Commun., vol. 1, no.1, Jan. 2004, pp. 44-59.
- [13]. M Ramadan, M Al-Khedher, S Al-Kheder Intelligent anti-theft and tracking system for automobiles - International Journal of Machine Vol.4, May 2012,pp.116 120
- [14] G Rajesh, N Suresh "Automation of Public Transportation Service Information" —International journal for communication and research Vol2, June 2013, pp.125-130
- [15]. P Singal, D Chhillar "A Review on GPS and its Applications in Computer Science" International Journal of Electrical Electronics and computer science research Vol 10,May 2014.
- [16] L. Chandrasekha, V.Santhi Sri" Advanced public transportation systems" International Journal of Engineering & Science Research, Vol-3, pp.2248-2254.